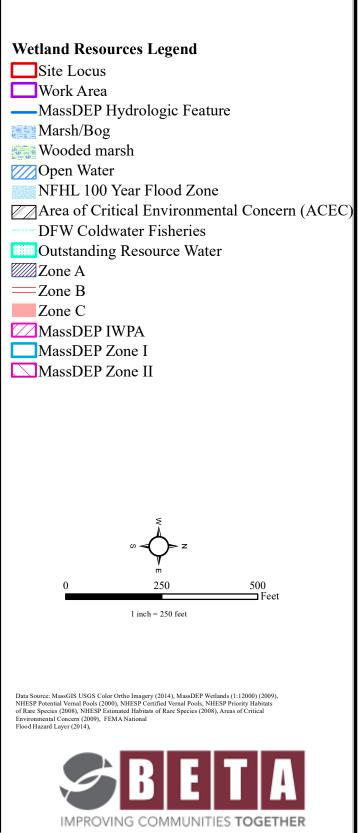


Figure 3 Environmental Resources Map Former Uniroyal & Facemate Properties Chicopee, MA



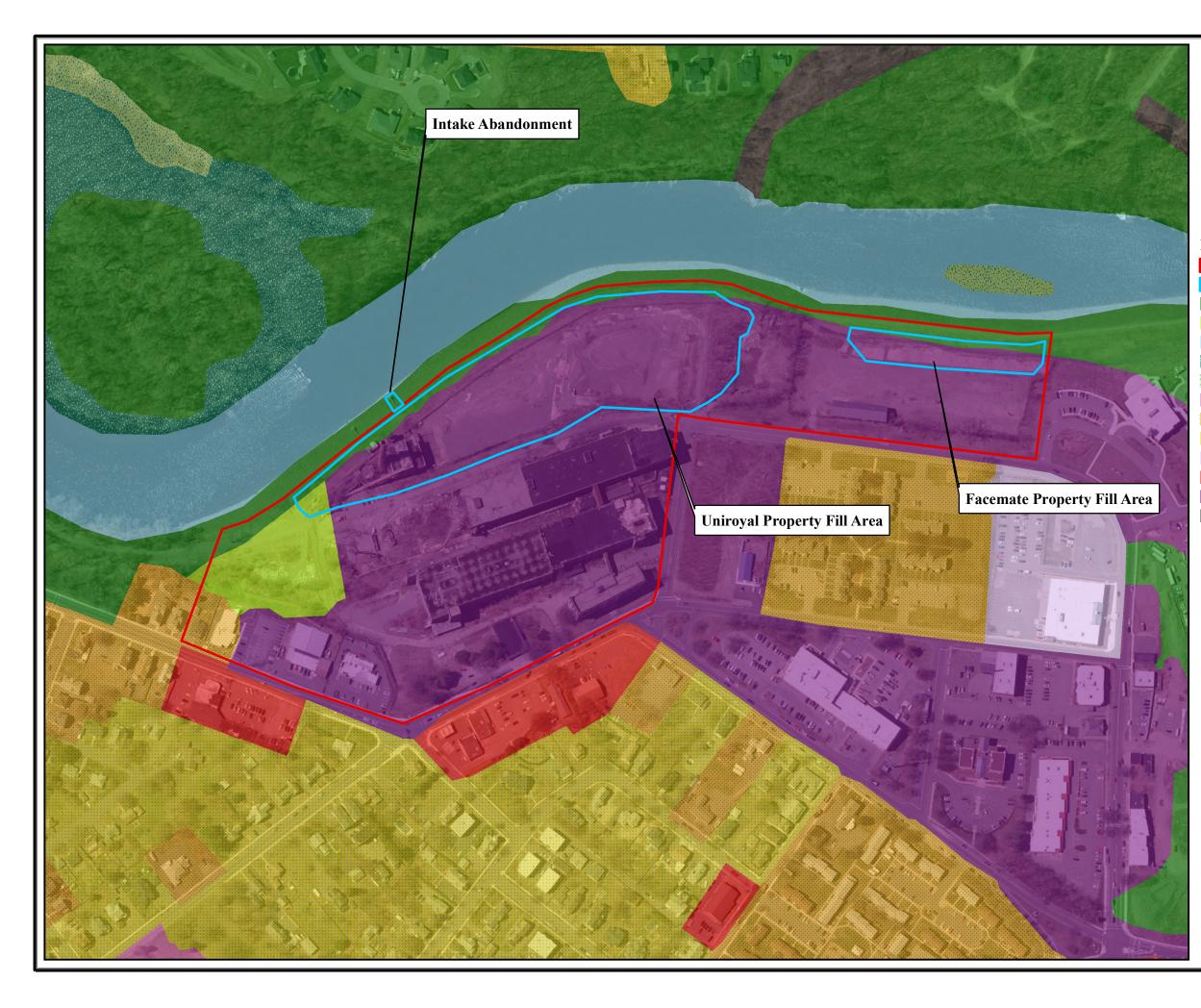
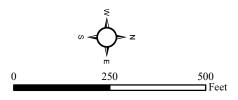


Figure 4 Land Use Map Former Uniroyal & Facemate Properties Chicopee, MA

Land Use Legend

Site Locus
Work Area
Forest
Open Land
Water
Forested Wetland
Porested Wetland
Participation Recreation
Multi-Family Residential
High Density Residential
Urban Public/Institutional
Commercial
Industrial
Powerline/Utility



1 inch = 250 feet

Data Source: MassGIS USGS Color Ortho Imagery (2014), MassDEP Wetlands (1:12000) (2009), NHESP Potential Vernal Pools (2000), NHESP Certified Vernal Pools, NHESP Priority Habitats of Rare Species (2008), NHESP Estimated Habitats of Rare Species (2008), Areas of Critical Environmental Concern (2009), FEMA National Flood Hazard Layer (2014),



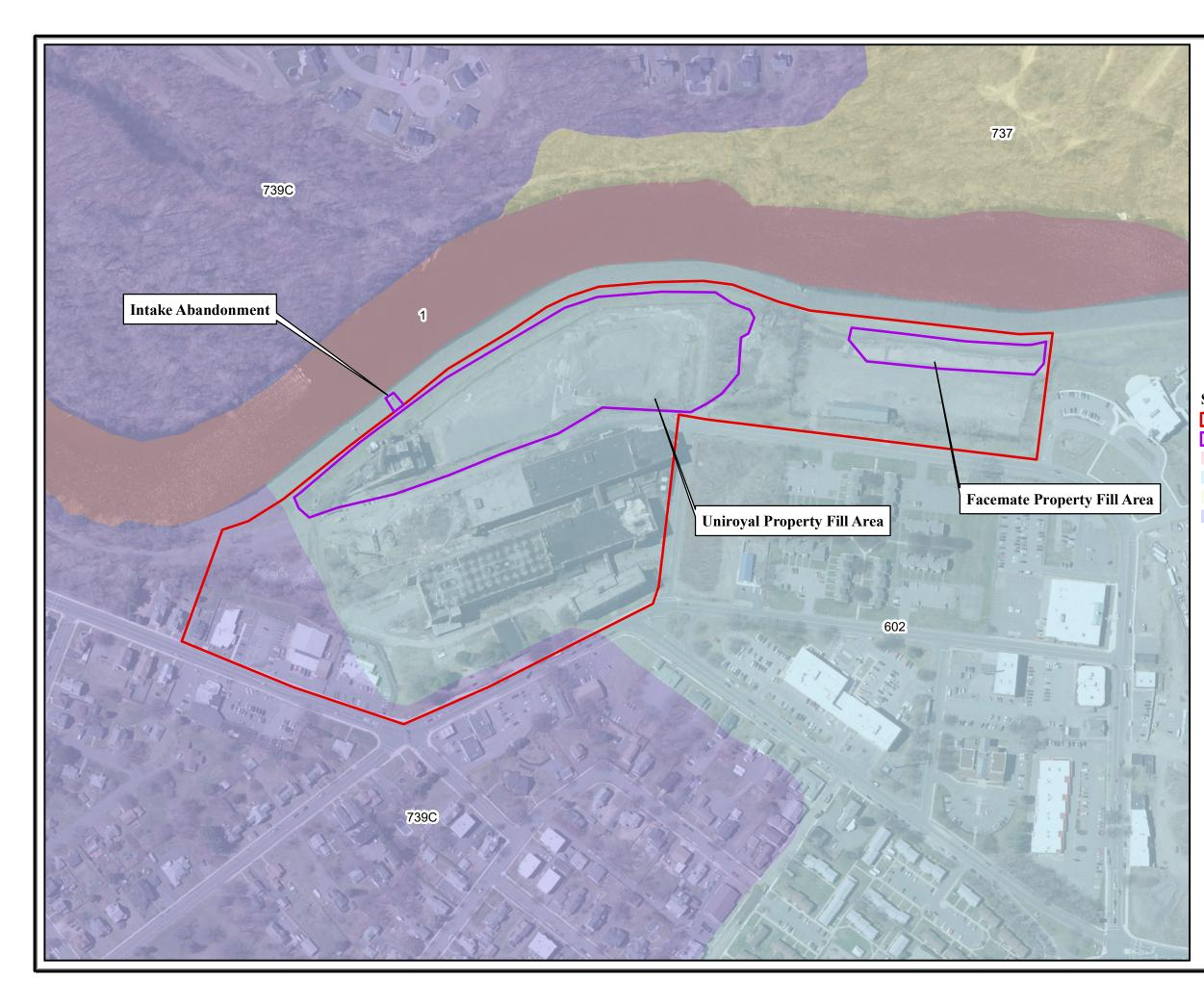
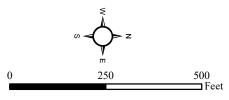


Figure 5 Soils Map Former Uniroyal & Facemate Properties Chicopee, MA

Soils Legend Site Locus Work Area 1 - Water 602 - Urban Land 737 - Terrace Escarpments 739C - Urban land-Hinckley-Windsor Association, 0 to 15 percent slopes



1 inch = 250 feet

Data Source: MassGIS USGS Color Ortho Imagery (2014), MassDEP Wetlands (1:12000) (2009), NHESP Potential Vernal Pools (2000), NHESP Certified Vernal Pools, NHESP Priority Habitats of Rare Species (2008), NHESP Estimated Habitats of Rare Species (2008), Areas of Critical Environmental Concern (2009), FEMA National Flood Hazard Layer (2014),



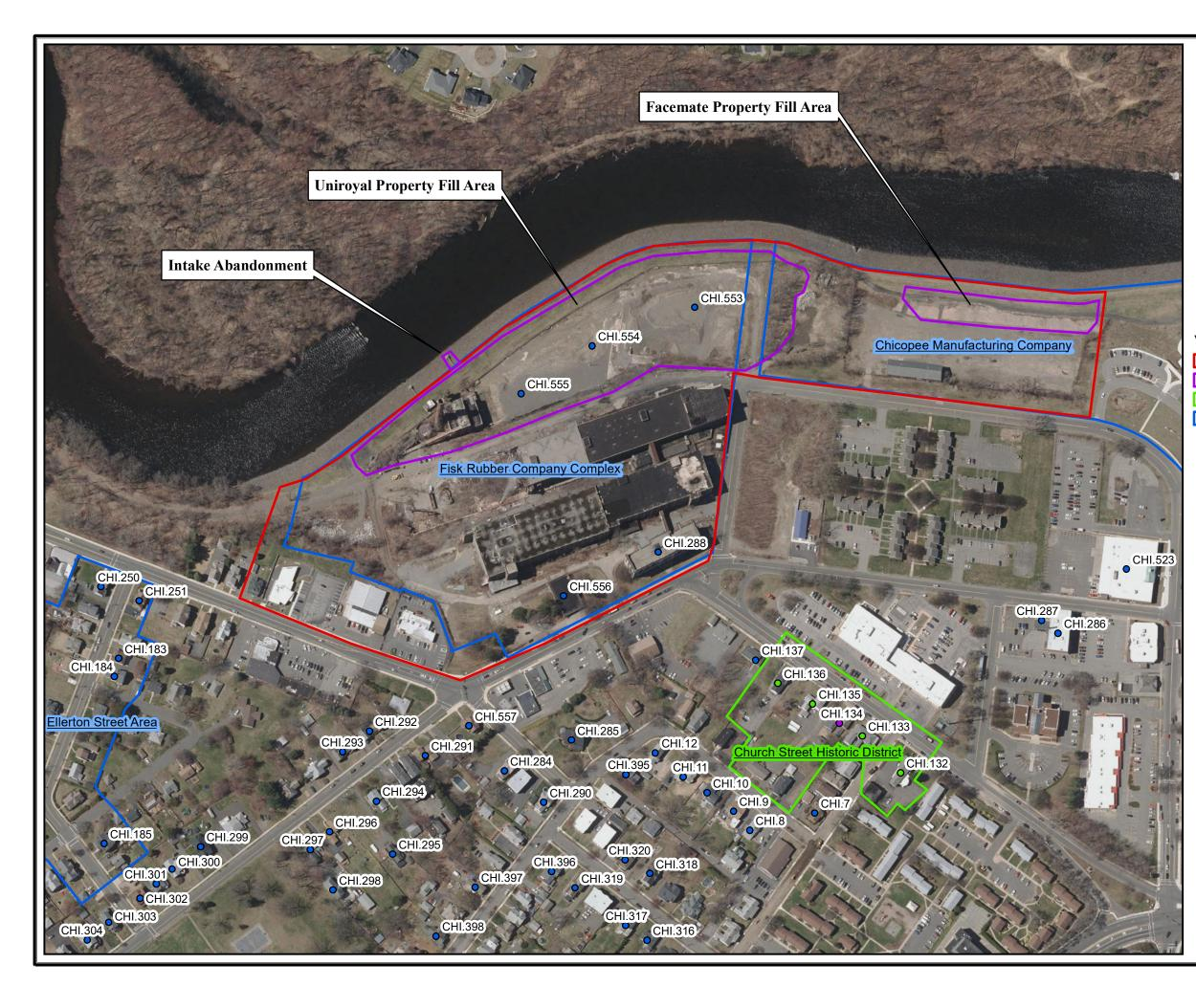
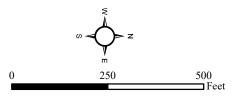


Figure 6 Historic Resources Map Former Uniroyal & Facemate Properties Chicopee, MA

Wetland Resources Legend

- Site Locus
- Work Area
- Local Historic District
- Inventoried Area
- Inventoried Property
- Local Historic District
- National Register of Historic Places and Local Historic District



1 inch = 250 feet

Data Source: MassGIS USGS Color Ortho Imagery (2014), MassDEP Wetlands (1:12000) (2009), NHESP Potential Vernal Pools (2000), NHESP Certified Vernal Pools, NHESP Priority Habitats of Rare Species (2008), NHESP Estimated Habitats of Rare Species (2008), Areas of Critical Environmental Concern (2009), FEMA National Flood Hazard Layer (2014),



National Flood Hazard Layer FIRMette



Legend

Figure 7

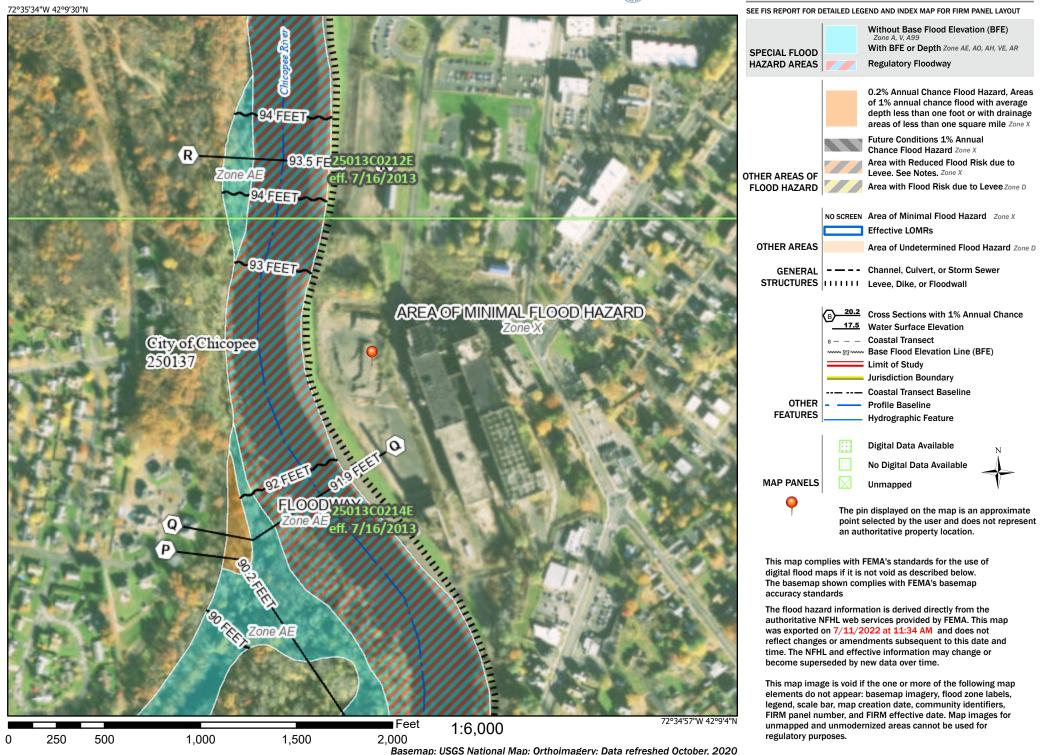


Figure 8

Chicopee 2020 Environmental Justice Populations



7/11/2022, 11:07:36 AM

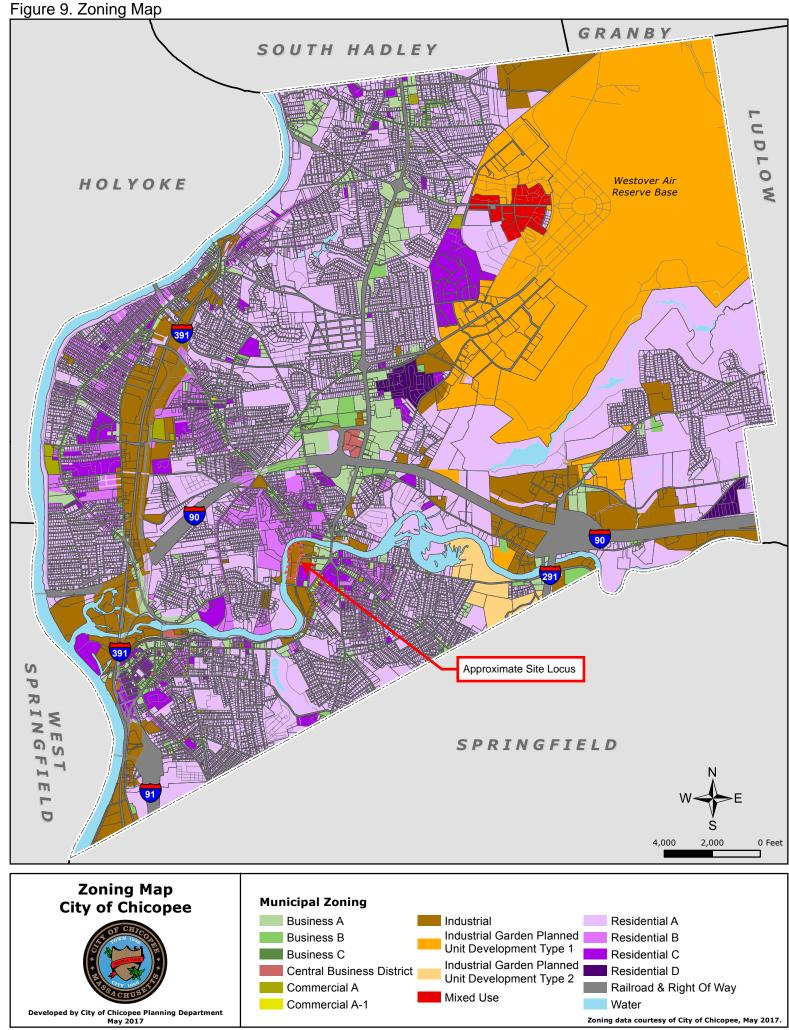
EJ 2020 with criteria explanation

Minority: the block group minority population is >= 40%, or the block group minority population is >= 25% and the median household income of the municipality the block group is in is < 150% of the Massachusetts median household income

Income: at least 25% of households have a median household income 65% or less than the state median household income

Minority and income

			1:18,056	
	0	0.15	0.3	0.6 mi
ome	0	0.23	0.45	0.9 km



Document Path: X:\Maps\Planning\Zoning\MunicipalZoningMap\CityZoning_8.5x11.mxd